

0

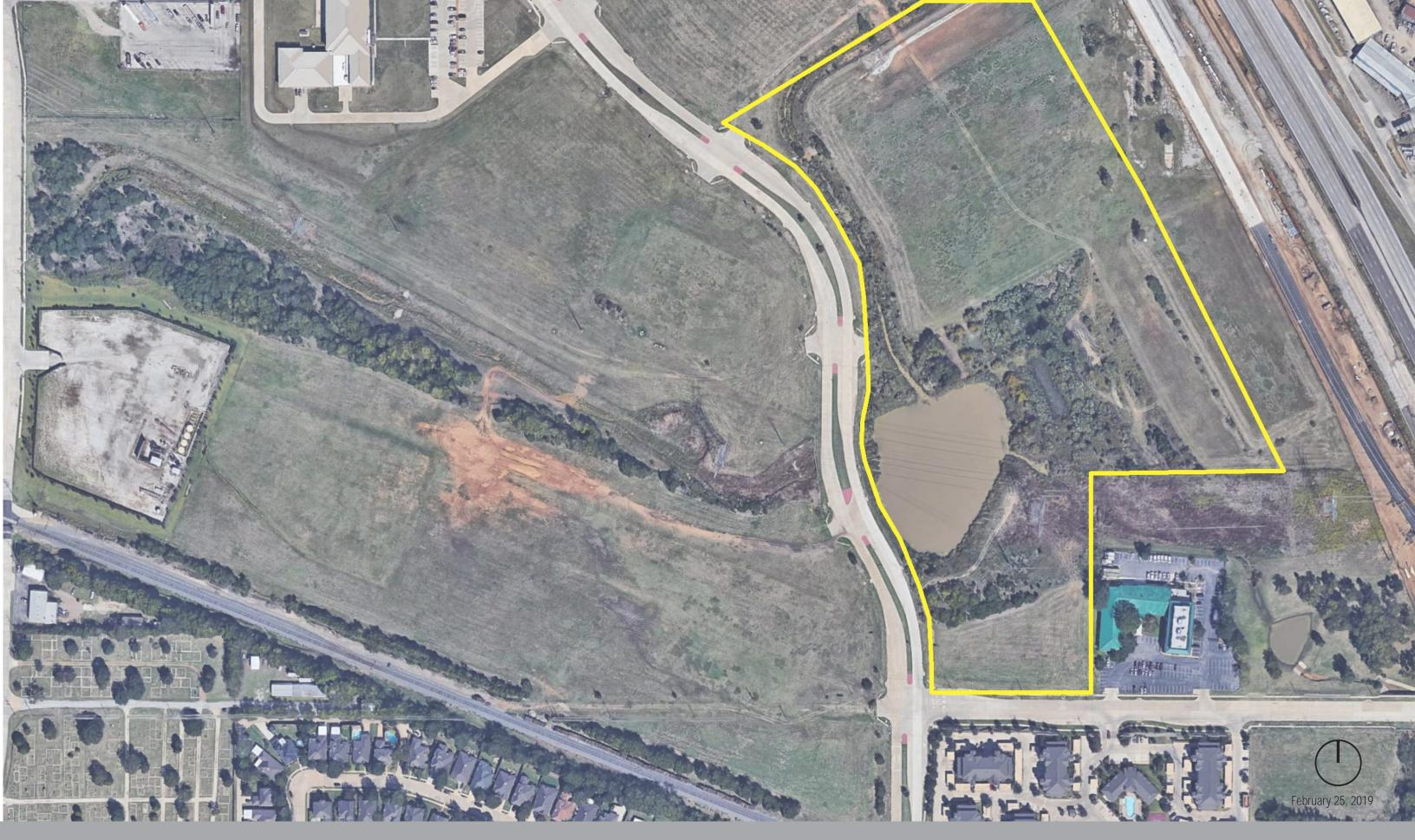
Ø

Ø


# **TalleyAssociates**

#### LEWISVILLE SUMMIT AVENUE

STREETSCAPE & PARK CONCEPTUAL PRESENTATION February 25, 2019



**EXISTING SITE** 



SITE MASTERPLAN

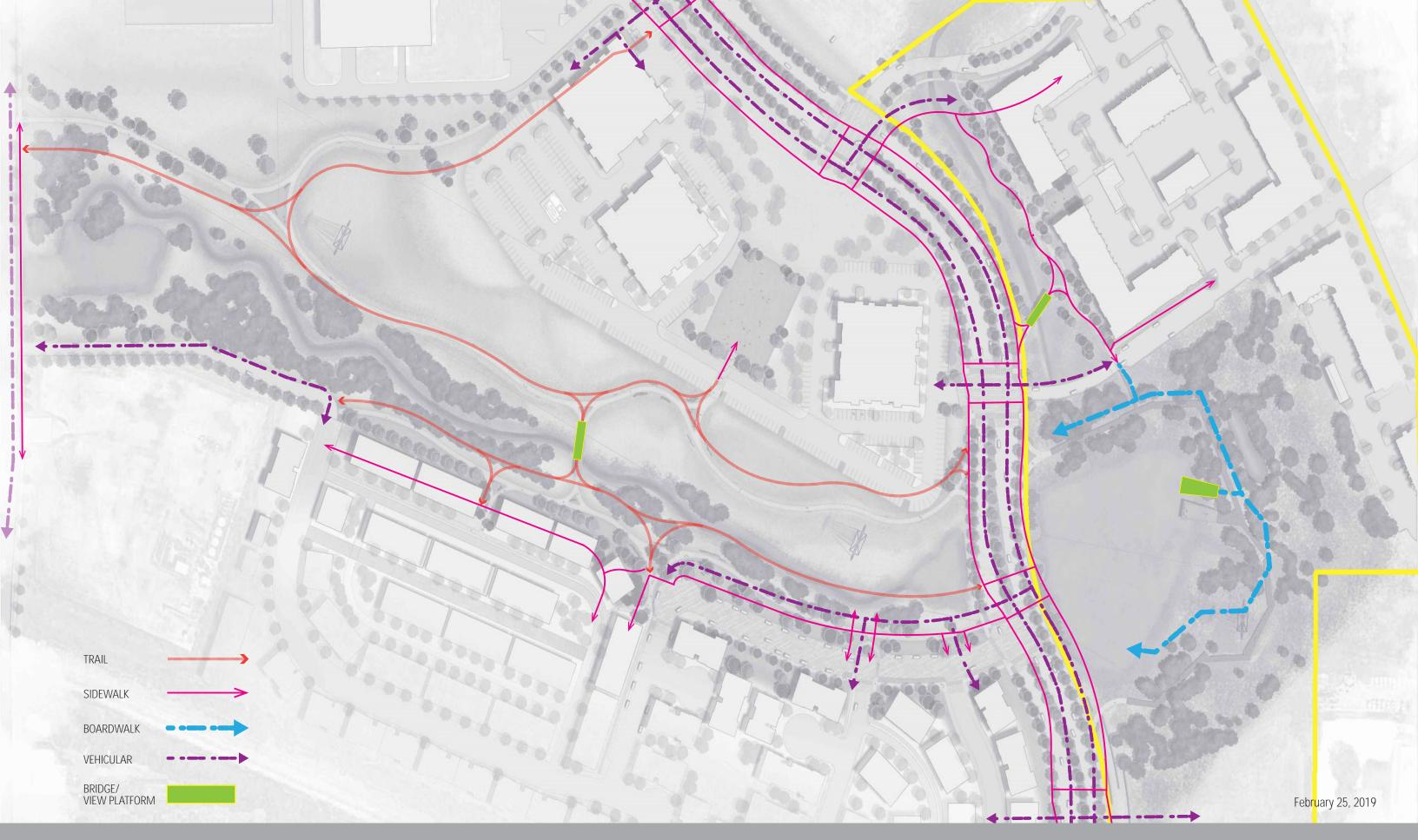
LEWISVILLE, TEXAS

#### **LEWISVILLE SUMMIT DEVELOPMENT** LEWISVILLE, TEXAS

#### NATURAL SYSTEMS

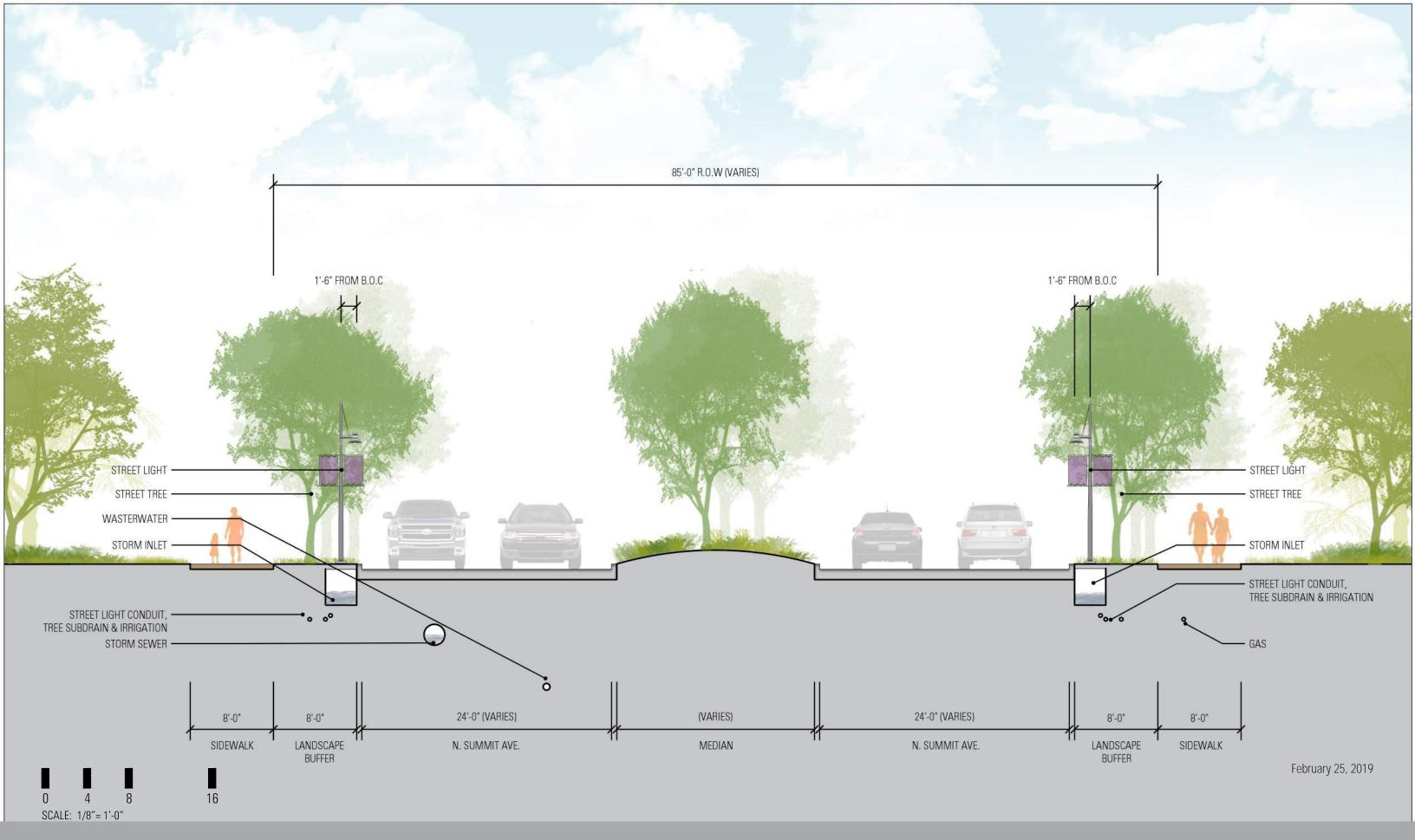


# SEMFI February 25, 2019



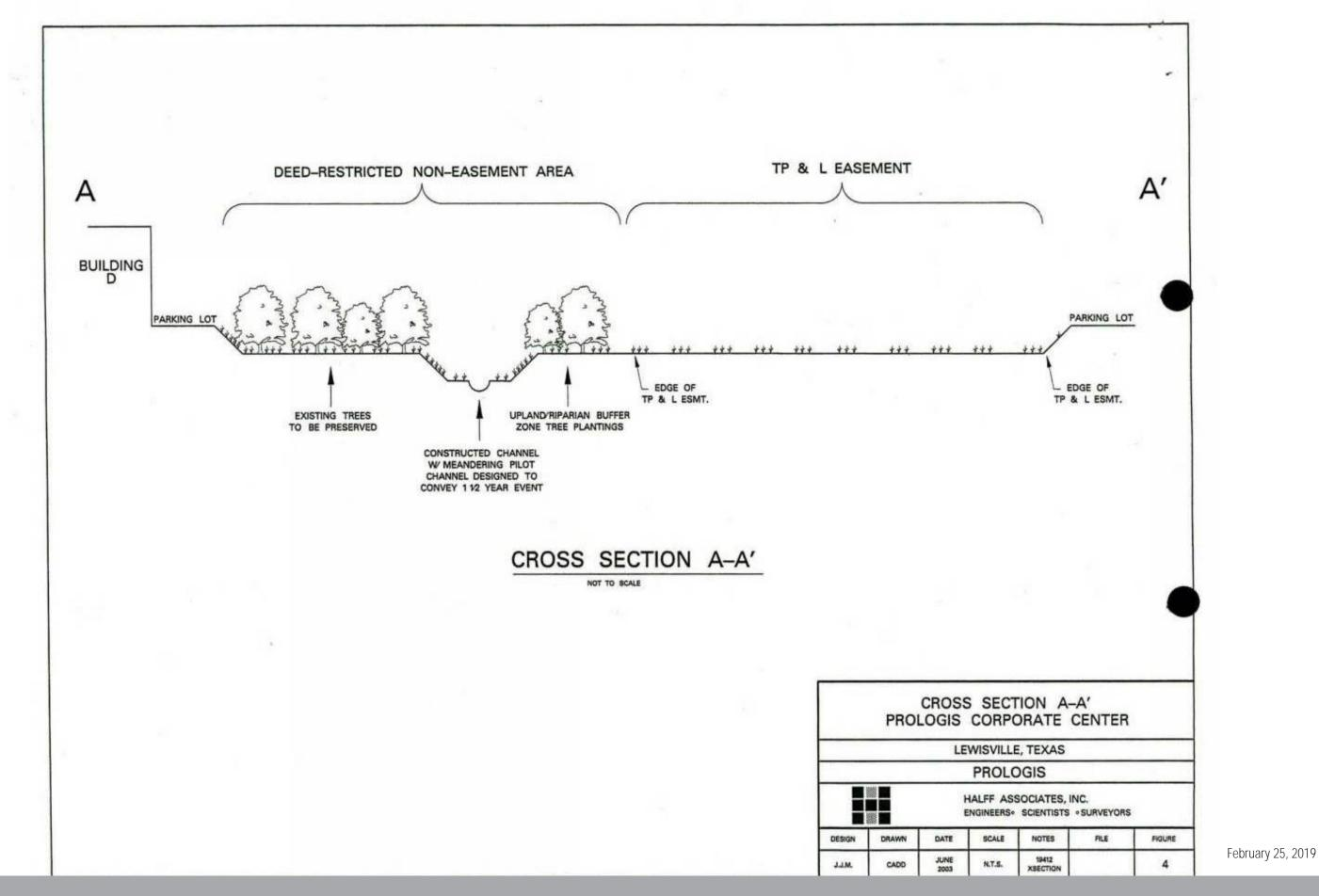
CIRCULATION

LEWISVILLE, TEXAS



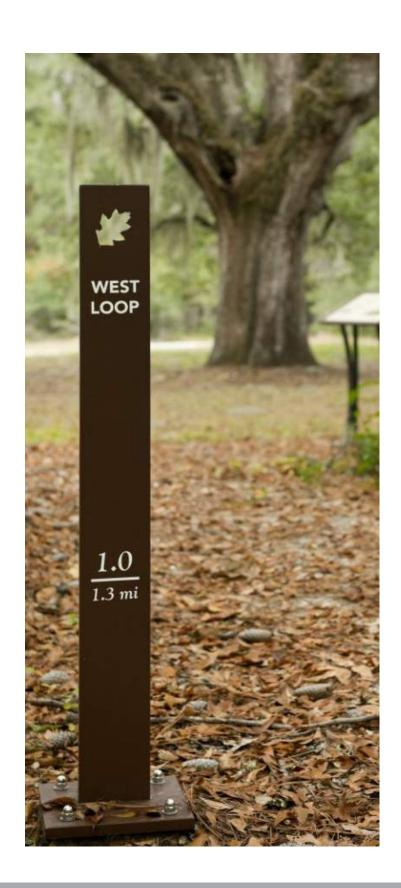
**TYPICAL STREETSCAPE SECTION** 


LEWISVILLE, TEXAS



PARK AND WATER CHANNEL CROSS SECTION

LEWISVILLE, TEXAS






#### **TRAIL HEADS & WAYFINDING**

LEWISVILLE, TEXAS

February 25, 2019













**STONE ELEMENTS** 

LEWISVILLE, TEXAS

#### TYPICAL CHARACTER















#### **VEGETATIVE CHARACTER**

LEWISVILLE, TEXAS

#### RIPARIAN ZONE BUFFER PLANTING







#### **PEDESTRIAN CIRCULATION ELEMENTS**



February 25, 2019

#### TRAIL AND MEADOW













## LEWISVILLE SUMMIT DEVELOPMENT

#### **PEDESTRIAN CIRCULATION ELEMENTS**

LEWISVILLE, TEXAS







February 25, 2019









**VEHICULAR CIRCULATION & CROSSWALKS** 

LEWISVILLE, TEXAS





**SPECIAL ELEMENTS** 

LEWISVILLE, TEXAS

February 25, 2019













**SPECIAL ELEMENTS** 



